West Area Planning Committee Presentation

OXFORD CITY COUNCIL

19/02749/FUL

46 and 47 St ClementsOxfordOX4 1AG



Site Location Plan



4

Front view of no. 46 and 47 St Clement's Street





Rear view of site from Caroline Street

Wider rear view of site from Caroline Street





Existing rear extension at no. 46



Existing rear extension at no. 47



Relationship of existing extensions and outbuilding



Boundary wall and adjoining property at no. 48



Boundary wall and adjoining property at no. 45



Front elevation of outbuilding



Side elevation of outbuilding

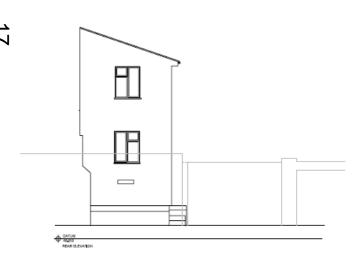


Section 1 6 PROPOSED DEVELOPMENT 46 & 47 ST, CLEMENTS OXFORD GXON DATUM DATUM VARID REAR ELEVATION NT

Existing Elevations



Existing Outbuilding Elevations

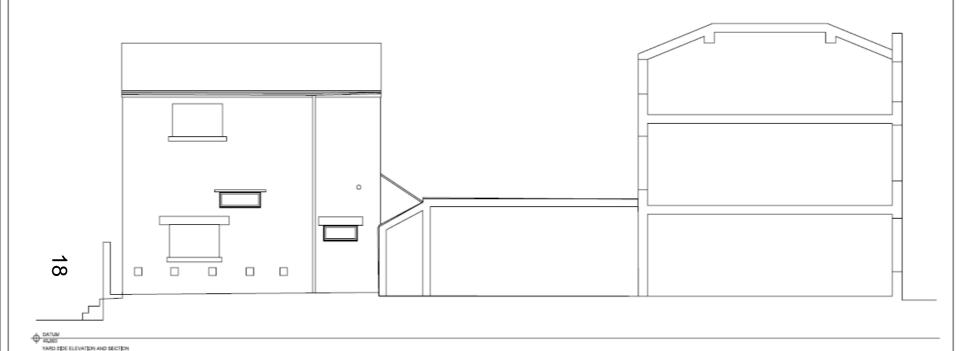


DATUM
 49,200
 VARD FRONT ELEVATION

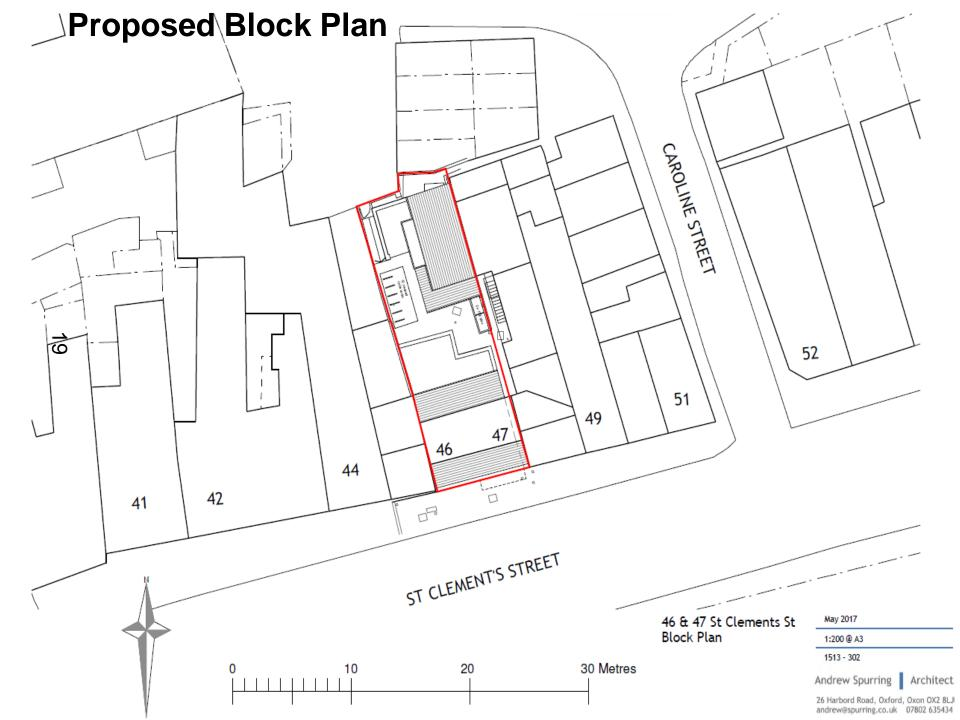


Existing Outbuilding Elevation and Section of nos. 46 and 47











46 & 47 St Clements St Proposed elevations

Andrew Spurring Architect

26 Harbord Road, Oxford, Oxon OX2 8LJI andrew@spurring.co.uk 07802 635434

elevation B elevation B **Proposed Floorplans** flat elevation A Room 8 o Caretaker 46 & 47 St Clements St Room 6 Room 12 Proposed plans Jan 2017 1:100 @ A3 ground floor plan 1513 - 300A first floor plan second floor plan Andrew Spurring Architect 10 Metres 26 Harbord Road, Oxford, Oxon OX2 8LJ andrew@spurring.co.uk 07802 635434

This page is intentionally left blank